Location

Brookville Lake is located in Franklin and Union counties on the East Fork of the Whitewater River. The Dam is about one-half mile above Brookville, Indiana, 77 miles southeast of Indianapolis, and 36 miles northwest of Cincinnati, Ohio.

Purpose

Brookville Lake was authorized under the Flood Control Act of 1938. Louisville District of the U.S. Army Corps of Engineers designed, built, and operates the project for flood control in the Whitewater Valley to reduce flood flows in the Ohio River.

During the fall and winter months, when excessive rainfall is likely, the lake is kept at a relatively low level referred to as winter pool. Should heavy rains occur, surface water runoff is stored in the lake until the swollen streams and rivers below the dam have receded and can handle the release of the stored water without damage to lives nor property.

The Corps also developed the lake for municipal and industrial water supply. The State of Indiana has contracted with the Corps for water supply storage.

Benefits

Construction began in November 1965, and the project became operational in January 1974. Brookville Lake has prevented over \$39 million in flood damages and provided over \$411 million in visitor recreation expenditures. The project was built at a cost of \$45,402,865. In addition to flood protection and recreation, Corps lakes provide immeasureable benefits to the local economy.

Partnerships & Recreation Facilities

The recreation facilities at the lake are operated and maintained by the State of Indiana Department of Natural Resources (IDNR), with the exception of the Dam, Tailwater and Overlook Recreation Areas, which the Corps operates and maintains. Recreation facilities include beaches, boat ramps, campgrounds, fishing piers, an 18-hole golf course, hiking trails, lodging, marinas, picnic areas, playgrounds, restaurant, shooting & archery ranges and a tailwater trout fishing area.

·səuunoo Dial 9-1-1 while in Fayette, Franklin and Union Emergency Telephone Numbers

.vog.^{NI.}qms..www

Campground Information/Reservations

Phone: 866-622-6746 or

moo.msinuoteneibnitisiv.www 0066-776-008 :5nodT 40204 VI , siloqanaibnl One North Capitol, Suite 600 Insing Office of Tourism Development

Share the Water Safely

ushermen. boating. Keep your distance from other boats and capsizing, talls overboard, and collisions. Be sate while The leading causes of boating accidents are

be deadly for anyone on the water. and the effects of the sun, wind, and glare, alcohol can combination with motion and engine noise of the boat fatigue, and affects coordination and balance. In 50 percent of fatal boating accidents. Alcohol induces Alcohol is believed to be a factor in more than

Life jackets prevent serious injury or death, but will

only work when worn properly.

of Engineers Louisville District®









Brookville Lake's downstream area attracts trout fishing

enthusiasts.

April 2017


CELRL-OP-MR-K-001

If you like to canoe, Indiana's largest canoe race, Canoefest, is held once a year starting at the Tailwater Recreation Area.










Brookville Lake

Indiana



Additional Information

lim.yms.ece.army.mil 1076-748-267 :5non9 Brookville, IN 47012 10064 Overlook Rd. U.S. Army Corps of Engineers Project Manager

Public Affairs Office

www.lrl.usace.army.mil/media Phone: 502-315-6766 Louisville, KY 40201-0059 90. Box 59 U.S. Army Engineer District, Louisville

mb/vog.ni.www Phone: 765-647-2657 or 765-647-2658 Brookville, IN 47012 14108 State Road 101 Department of Natural Resources Office

which it owes its existence. origin and annually relives some of the historic events to

provide many enjoyable areas for recreation activities. Areas and Whitewater Memorial State Park. These sites of Natural Resources provide two State Recreation Also nearby, the State of Indiana's Department

Annual Events

Recreation Area. Annual Jr. Sportsmen Fishing Derby in our Tailwater weekend, the Brookville Lake Anglers Club hosts the Since 1984, on the Saturday of Father's Day

race in Indiana. Be sure not to miss Canoefest - the largest canoe

οττοΝ

or regulations. accordance with applicable federal, state and local laws Hunting, fishing and trapping are permitted in not hesitate to report it to any park ranger on duty. disturbed by violators of this basic principle, do rights of others. Should your visit to the lake be While in the park, please be considerate of the

Area History and Features

in the State of Indiana. one of the most picturesque and historically significant River Valley. This area has long been acknowledged as Brookville Lake lies in the heart of the Whitewater

Treaty of Greenville. the region as early as 1795, following the signing of the However, the tribes abandoned their claims on much of the Whitewater River were favorite resorts for hunting. Delawares, and the Illinois. The hills and valleys along several Native American tribes, notably the Miamis, the The earliest settlers of the region encountered

Dunlapsville, as well as Templeton and Hanna Creeks. of the area, including the towns of Connersville and been permanently fixed to the landmarks and cities Many of the family names of the early pioneers have way up the Whitewater Valley from Kentucky and Ohio. for farming, a constant stream of settlers found their water and the rich, level, river bottoms, ideally suited was settled in earnest. Attracted by the pure abundant During the next decade, the Whitewater valley

Brookville his home. However, tollowing the transfer period of 1825 to 1840, every Governor of Indiana called the cultural and political center of Indiana. During the During the early expansion days, Brookville became The town of Brookville was officially born in 1808.

of the State Land Office from Brookville to Indianapolis

the canal. The Metamora community takes pride in its mill which is powered by the flow of water through chamber of the old canal, and visit an operating grist

can ride on a canal boat, lock through an original lock

In Metamora, a 14-mile portion of the Whitewater

Canal was the most important means of transportation was initiated. Running a total length of 101 miles, the

in the 1820's, the growth and development of the

In 1834, the construction of the Whitewater Canal

Indiana Department of Natural Resources. Visitors Canal is still in operation under the direction of the

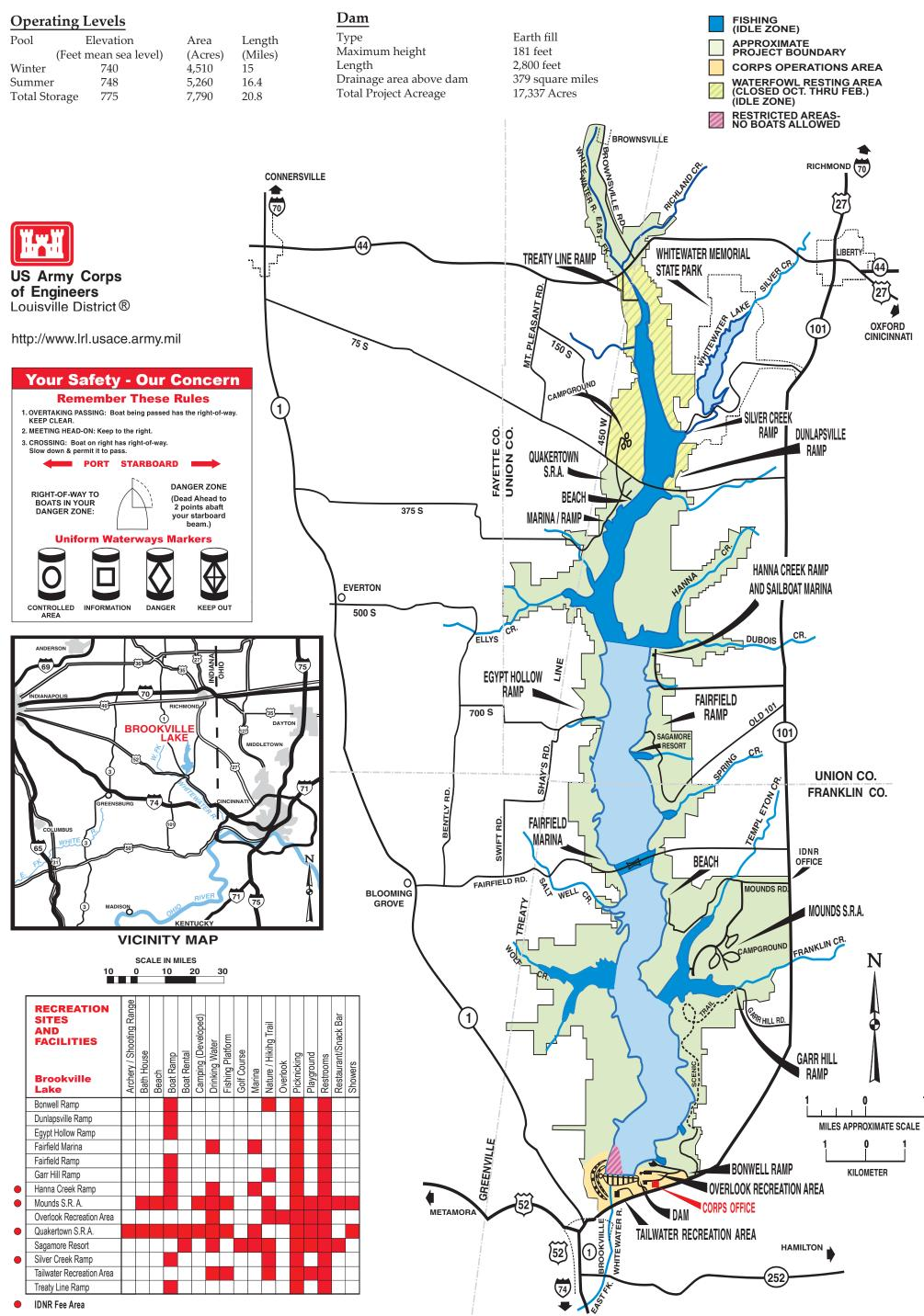
Points of Interest

Whitewater Valley slowed.

of the period.

Brookville Lake

Indiana





RECREATION SITES AND FACILITIES Brookville Lake	Archery / Shooting Range	Bath House	Beach	Boat Ramp	Boat Rental	Camping (Developed)	Drinking Water	Fishing Platform	Golf Course	Marina	Nature / Hikihg Trail	Overlook	Picknicking	Playground	Restrooms	Restaurant/Snack Bar	Showers
Bonwell Ramp																	
Dunlapsville Ramp																	
Egypt Hollow Ramp																	
Fairfield Marina																	
Fairfield Ramp																	
Garr Hill Ramp																	
Hanna Creek Ramp																	
Mounds S.R. A.																	
Overlook Recreation Area																	
Quakertown S.R.A.																	
Sagamore Resort																	
Silver Creek Ramp																	
Tailwater Recreation Area																	
Treaty Line Ramp																	